# Sketch Plat Approved 26 Attached Residential Units In Forsyth County

0 Holtzclaw Rd, Cumming, GA 30041

#### RAW LAND FOR SALE

Chase Unger, CCIM 678.234.5791 cunger@nortoncommmerial.com



## Property Summary

0 Holtzclaw Rd, Cumming, GA 30041

#### RAW LAND FOR SALE



#### **PROPERTY DESCRIPTION**

Norton Commercial & Acreage Group is proud to present this  $5.67\pm$  acre parcel located off of Hwy 369 in Cumming, GA. The subject property recently received sketch plat approval for 26 attached residential units. Located minutes from GA-400 and Lake Lanier, this is a rare opportunity for a developer looking to capitalize on the desirability of Forsyth County. Contact broker for additional details.

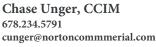
### **PROPERTY HIGHLIGHTS**

- Sketch plat approval for 26 townhomes (April 2024)
- · Fee-simple residential development opportunity
- · All utilities, sewer in close proximity
- Located in East Forsyth HS district
- Located 1 mile from GA-400 and new Exit 18 interchange

#### OFFERING SUMMARY

Asking Price:	\$1,430,000
Price per Unit:	\$55,000/unit
Lot Size:	5.67± Acres
Zoning:	R3
APN:	239 018

DEMOGRAPHICS	1 MILE	5 MILES	10 MILES
Total Households	580	13,160	55,571
Total Population	1,509	36,336	160,784
Average HH Income	\$83,220	\$87,899	\$87,928

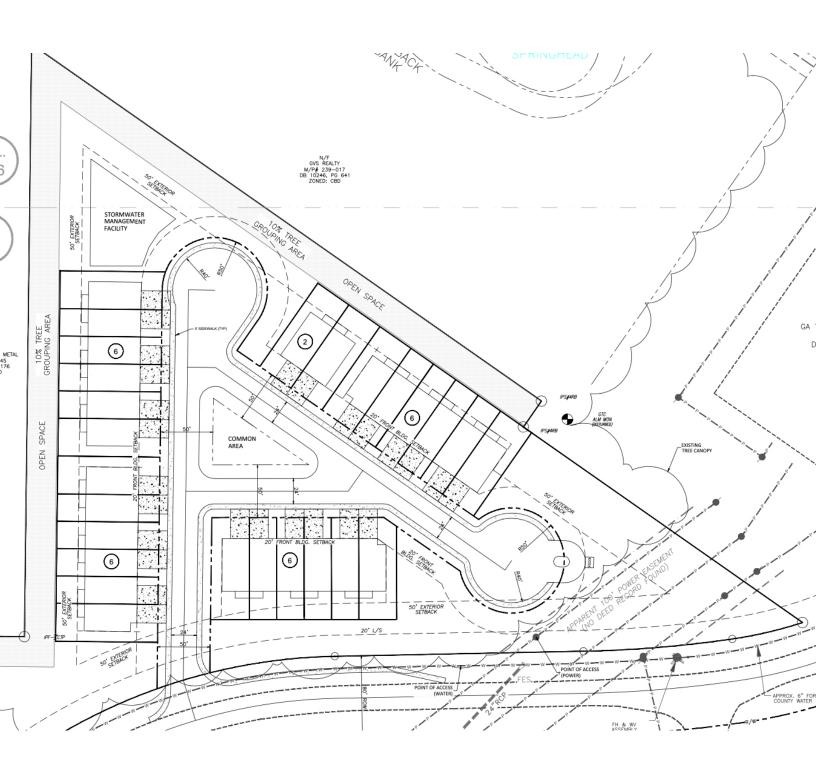




## Site Plan

0 Holtzclaw Rd, Cumming, GA 3004

#### RAW LAND FOR SALE





Chase Unger, CCIM 678.234.5791 cunger@nortoncommerial.com

## Additional Photos

0 Holtzclaw Rd, Cumming, GA 3004

### LAND FOR SALE

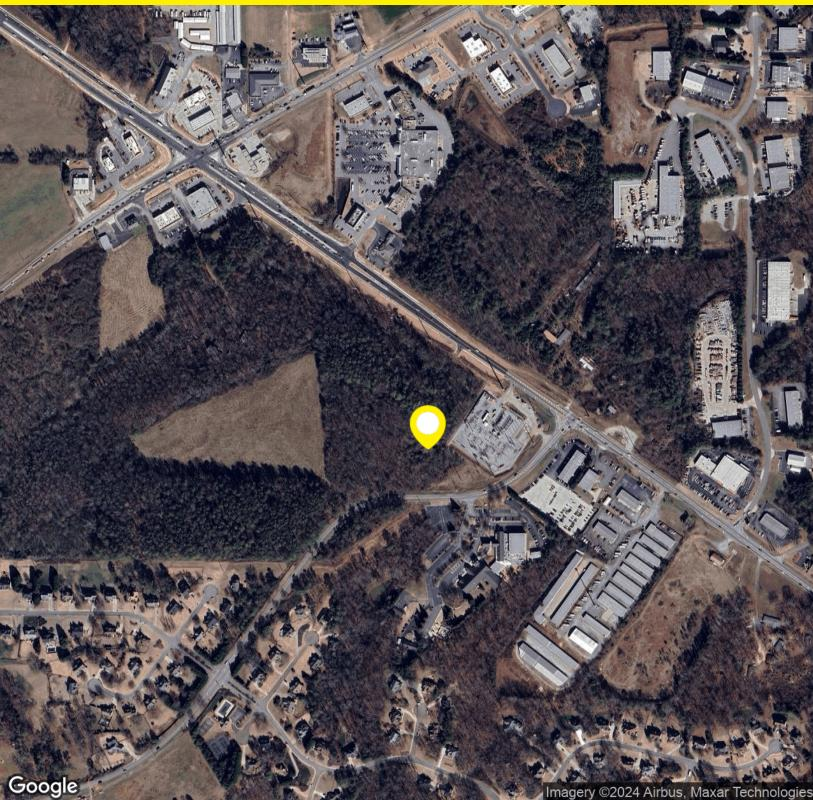


Chase Unger, CCIM 678.234.5791 cunger@nortoncommmerial.com



## Location Map 0 Holtzclaw Rd, Cumming, GA 30041

#### RAW LAND FOR SALE





Chase Unger, CCIM 678.234.5791 cunger@nortoncommmerial.com

## Demographics

0 Holtzclaw Rd, Cumming, GA 3004<sup>-</sup>

#### RAW LAND FOR SALE Dawsonville Murrayville Tate (53) 9 Lula Nelson (129) 575 23 (19) Silver City **Ball Ground** (52) (372) Matt Gainesville Chestatee **Coal Mountain** McEver Macedonia Canton (20) (20) Oakwood Cumming (11) Flowery Branch Talmo (140) (372) Pendergrass Buford Braselton Sugar Hill 10 85 Map data ©2024 Google Milton

1 MILE	5 MILES	10 MILES
1,509	36,336	160,784
37.3	38.5	36.8
36.2	37.9	36.2
38.2	39.0	37.4
1 MILE	5 MILES	10 MILES
580	13,160	55,571
2.6	2.8	2.9
\$83,220	\$87,899	\$87,928
\$300 834	\$282 122	\$296,738
	1,509 37.3 36.2 38.2 1 MILE 580 2.6 \$83,220	1,509 36,336   37.3 38.5   36.2 37.9   38.2 39.0   1 MILE 5 MILES   580 13,160   2.6 2.8

2020 American Community Survey (ACS)

